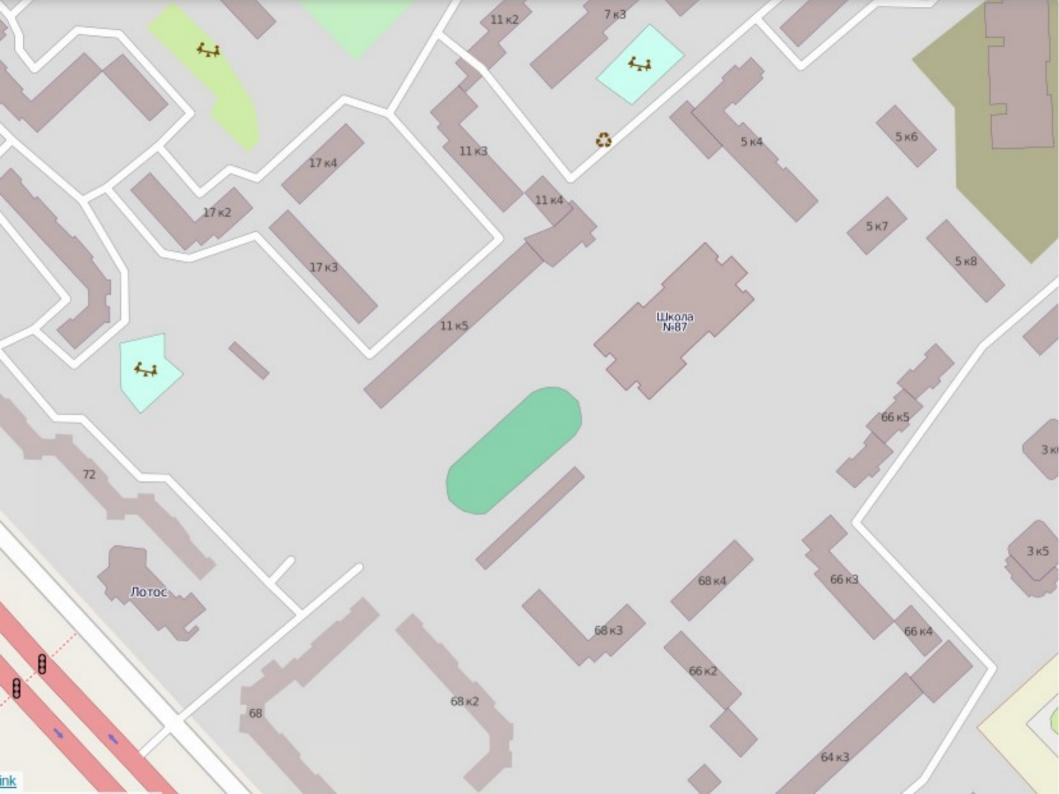
# OpenStreetMap address base: ready for prime time?

Maxim Dubinin sim@gis-lab.info

SotM Baltics 2013



## The Question

Can OpenStreetMap address database be used to create complete geographic datasets?

# Setup

- Creation of data layers for different features
- Large areas (Russia)
- Thousands objects
- Practical applications

#### You will find answers here for...

- 1. How good is OSM address database and fully automatic geocoding?
- 2. How much does postprocessing help?
- 3. How is completeness distributed across Russia?
- 4. How good is the quality compared to other geocoders?

# ...but, nothing about...

- What are the mistakes of geocoding and how it can be improved?
- What is the right scheme for addressing?
- When will OSM take over the world?

#### Some definitions

Result — correct lat/long for an address

Result ~ data preparation + geocoding + postprocessing

- Data prep make well structured address
- Geocoding find lat/long for it with osm.org.ru
- Postprocessing fix it manually if wrong

# Examples

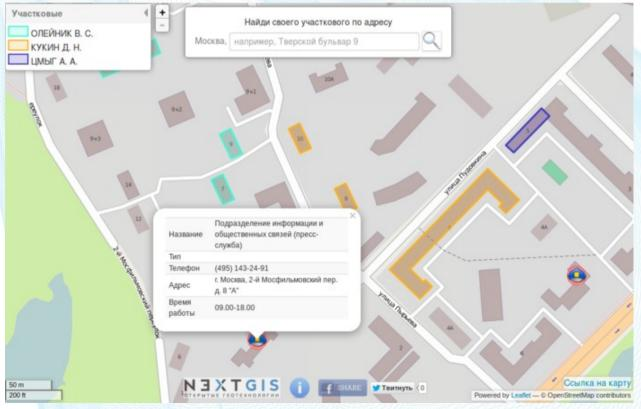
- OpenPolice where are the local cops in Moscow
- Elections where are the voting stations in Moscow
- Orphanages where are the children orphanages in Russia

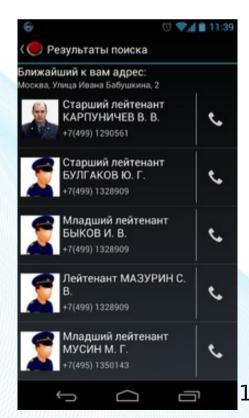
## Question 1

- 1. How good is OSM address database and fully automatic geocoding?
- 2. How much does postprocessing help?
- 3. How is quality distributed across Russia?
- 4. How good is the quality compared to other geocoders?

# OpenPolice

- Extract all addresses from 112.ru
- Geocode them
- Relate them to buildings in Moscow to get areas of responsibility

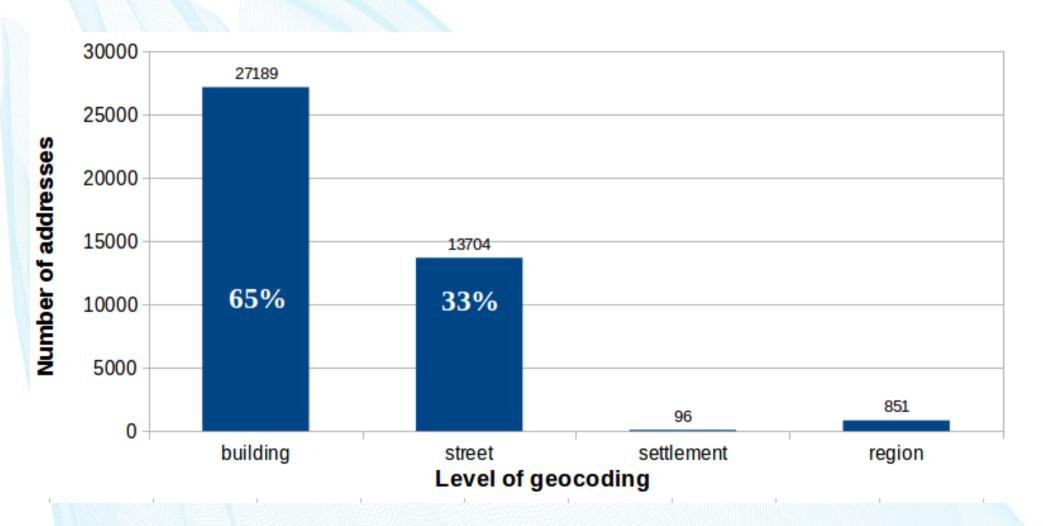




10 из 23

#### Results

Total: ~41000 addresses in Moscow

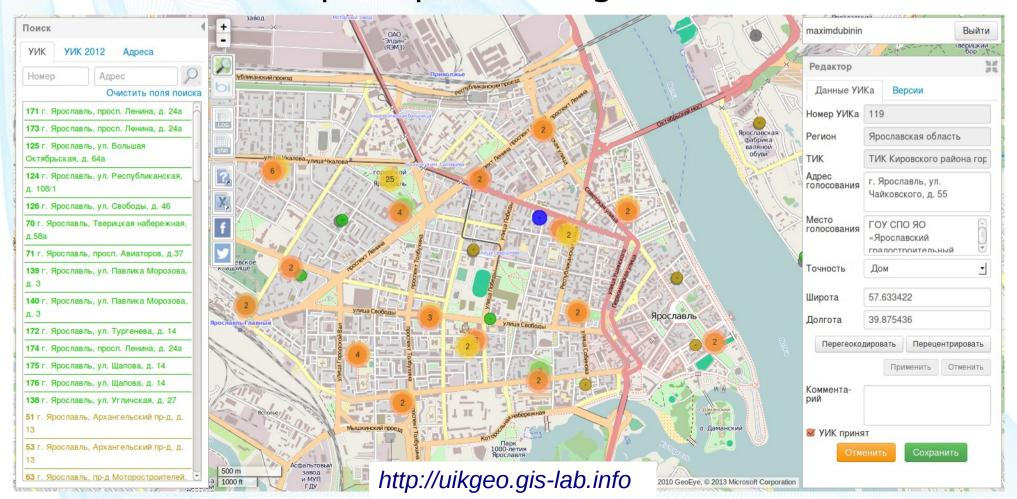


## Question 2

- 1. How good is OSM address database and fully automatic geocoding?
- 2. How much does postprocessing help?
- 3. How is quality distributed across Russia?
- 4. How good is the quality compared to other geocoders?

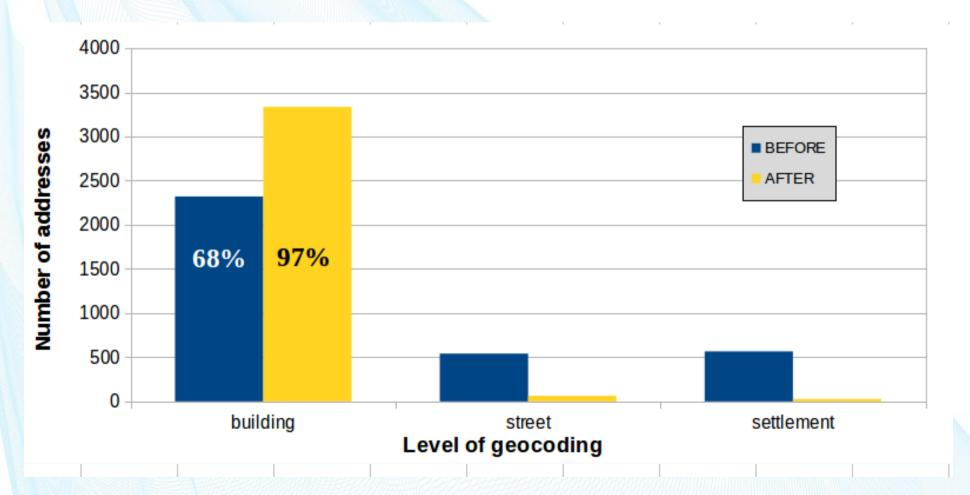
## Voting comissions

- Extract all addresses from public database
- Geocode them
- Crowdsource post-processing



#### Results

- Total: ~3500 addresses in Moscow
- Before post-processing VS after post-processing



## Question 3

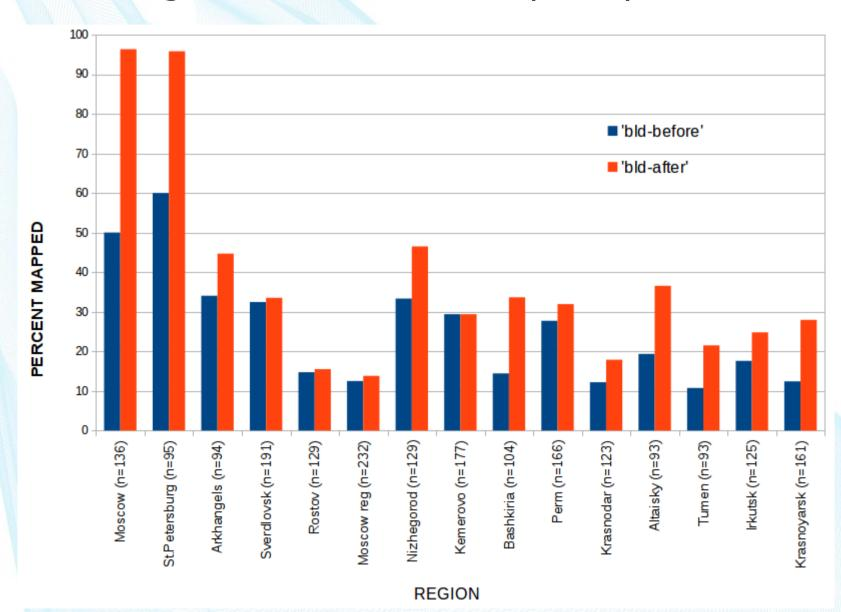
- 1. How good is OSM address database and fully automatic geocoding?
- 2. How much does postprocessing help?
- 3. How is completeness distributed across Russia?
- 4. How good is quality compared to other geocoders?

# Orphanages

- Extract all addresses from public database
- Geocode and post-process them
- All regions of Russia, ~5000 orphanages total, mean 50 per region

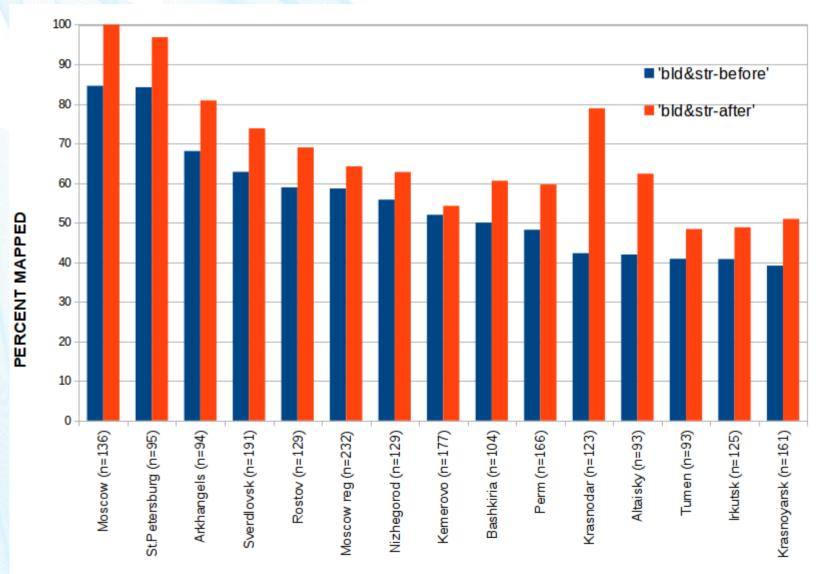
# Orphanages

Buildings before and after post-proc, % total



# Orphanages

Buildings and streets before and after post-proc,
 % total



## Question 4

- 1. How good is OSM address database and fully automatic geocoding?
- 2.How much does postprocessing help?
- 3. How is quality distributed across Russia?
- 4. How good is the quality compared to other geocoders?

# No project, just comparison

- Take few hundreds of addresses in different parts of Russia
- Geocode them with OSM and Yandex
- For each point, assign score: Building = 3,
  street = 2, settlement = 1
- Sum the scores up
- Compare

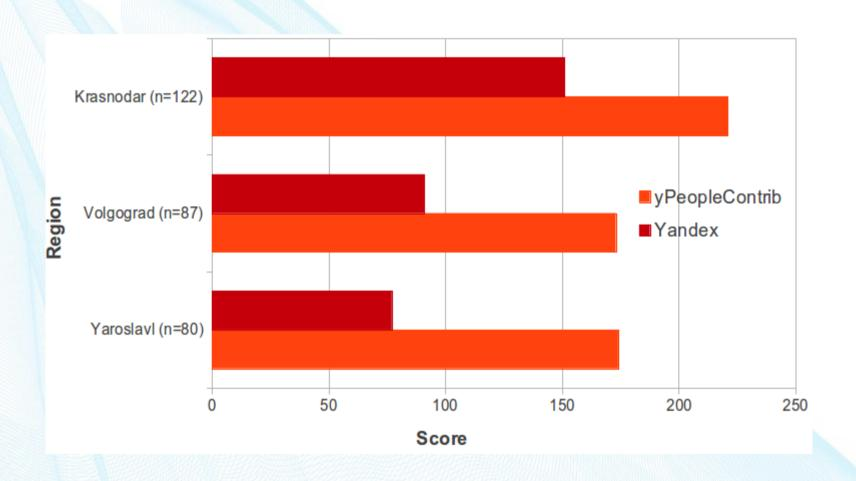
#### OSM vs Yandex

Summed scores for geocoding accuracy



#### Yandex

Yandex People's map contribution to total score



# How to get better?

- Map more ;)
- Improve automatic geocoding
- Create positive feedback loop with geocoding projects